



K-333



NEW SPLIT
TAX MAP APPROVED
ERK 2-23-99
INITIAL DATE

RICHLAND COUNTY
TAX MAP APPROVAL

BEARINGS ARE BASED ON
AN ASSUMED MERIDIAN



THE NORTH LINE OF
THE SE QTR. SEC. 27

THE NE CORNER OF
THE SE QTR. SEC. 27

D. & M. KARSMISKI
DEED VOLUME 757, PAGE 636
(35.63 AC)

THE PLACE OF
BEGINNING

S 89°29'45" E 820.00'

REF = 30'

S 00°30'15" W 146.00'

S 00°30'15" W 223.25'

STATE ROUTE 603

5.01 ACRES

N 00°19'56" W 310.29'

REF = 30'

S 84°24'50" W 820.10'

THE EAST LINE OF
THE SE QTR. SEC. 27

Douglas C. Seiler
SURVEYED BY: DOUGLAS C. SEILER
PROFESSIONAL SURVEYOR #6869
52-1/2 NORTH MAIN STREET
MANSFIELD, OHIO 44902



- ⊘ PK SPIKE SET
- ⊗ IRON PIN SET WITH CAP
STAMPED "SEILER 6869"

MEETS
MONROE TWP ZONING
William R. Volkmann

SURVEY PLAT FOR	
KARSMISKI	
PART SE QTR. SEC. 27, T-22, R-17 MONROE TOWNSHIP RICHLAND COUNTY, OHIO	
DATE: FEB. 12, 1999	SCALE: 1"=60'

Douglas C. Seiler
Professional Land Surveyor

52 1/2 North Main • Mansfield, Ohio 44902
(419) 525-3644

SURVEY DESCRIPTION

PART SE QUARTER SECTION 27
MONROE TOWNSHIP
RICHLAND COUNTY, OHIO

Situated in the Township of Monroe, County of Richland, State of Ohio and being a part of the Southeast Quarter of Section 27, Township 22 North, Range 17 West, more particularly described as follows:

Commencing at a PK spike set marking the northeast corner of said quarter; Thence, South 00 degrees 30 minutes 15 seconds West with the east line of said quarter, the same being the centerline of State Route 603, a distance of 146.00 feet to a PK spike set, the place of beginning of the parcel herein described;

Thence, continuing South 00 degrees 30 minutes 15 seconds West with said east line and said centerline, a distance of 223.25 feet to a PK spike set;

Thence, South 84 degrees 24 minutes 50 seconds West, passing through an iron pin set for reference at 30.00 feet, a total distance of 820.10 feet to an iron pin set;


Thence, North 00 degrees 19 minutes 56 seconds West a distance of 310.29 feet to an iron pin set;

Thence, South 89 degrees 29 minutes 45 seconds East, passing through an iron pin set for reference at 790.00 feet, a total distance of 820.00 feet to the place of beginning, containing 5.01 acres, according to survey by Douglas C. Seiler, Professional Surveyor #6869 on February 12, 1999, but subject to the right of way of State Route 603.

Iron pins set are 5/8" rods with caps stamped "SEILER 6869".

Bearings are based on an assumed meridian and are intended to be used for angular determination only.

NEW SPLIT
TAX MAP APPROVED
EAK 2-23-99
DATE DME



Douglas C. Seiler
Douglas C. Seiler
Professional Surveyor #6869

K-333