


K-9

SURVEY PLAT

For William & Penny Jasinski
Part Southwest Quarter, Section 36
Washington Township, T-20, R-18
Richland County, Ohio



Scale : 1" = 50'



Bearings are based on Survey H-333.

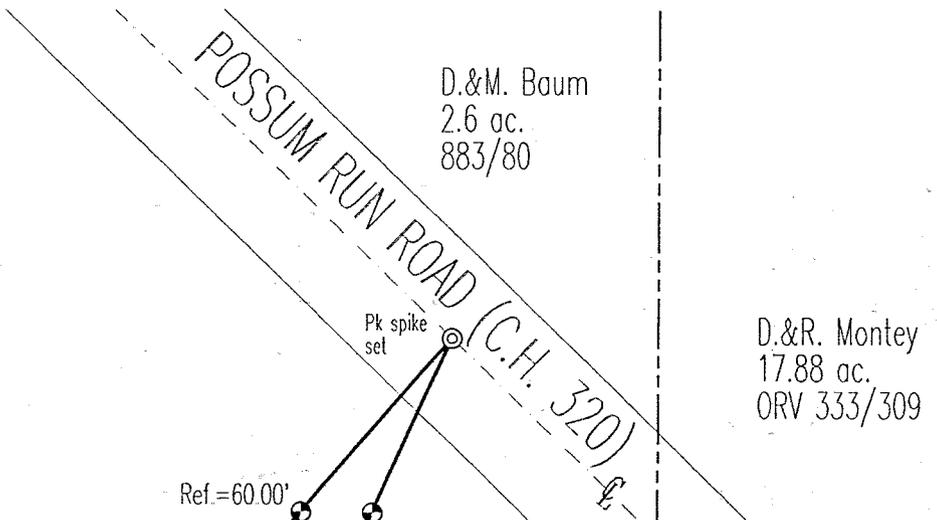
LEGEND

- Iron pin set with cap stamped "CLANCY 7178"
- Iron pin found



NEW SPLIT
TAX MAP APPROVED
EAK 8-24-98
INITIAL DATE

Warne R. Clancy
Warne R. Clancy P.S. #7178



D.&M. Baum
2.6 ac.
883/80

D.&R. Montey
17.88 ac.
ORV 333/309

J.&H. Eichof
18.5 ac.
316/376

W.&P. Jasinski
0.5 ac.
ORV 207/406

0.29 ac.

0.232 acres

Southeast Corner
Southwest Quarter

Southwest Corner
Southeast Quarter

0.47 ac.
ORV 491/599

N 36°05'50" W
20.46'

N 41°09'45" E
273.72'

S 24°33'56" W
245.00'

N 89°48'32" W
66.25'

N 89°48'32" W
155.00'

South Line, Southwest Quarter

DATE: 8/18/98
JOB NO.: W103197

SURVEY DESCRIPTION

Part Southwest Quarter, Section 36
Washington Township, T-20, R-18
Richland County, Ohio

Situated in the Township of Washington, County of Richland, State of Ohio, and being a part of the Southwest Quarter of Section 36 of Township 20, Range 18, more particularly described as follows:

Commencing for the same at an iron pin found marking the southeast corner of said southwest quarter; Thence, North 89 degrees 48 minutes 32 seconds West with the south line of said quarter, a distance of 155.00 feet to an iron pin set marking a southeasterly corner of an existing 18.5 acre parcel owned by J.& H. Eichof (316/376), the Place of Beginning;

Thence, continuing with said quarter section line North 89 degrees 48 minutes 32 seconds West, a distance of 66.25 feet to an iron pin found thereon;

Thence, North 36 degrees 05 minutes 50 seconds West, a distance of 20.46 feet to an iron pin set;

Thence, North 41 degrees 09 minutes 45 seconds East, passing an iron pin set for reference at 213.72 feet, a distance of 273.72 feet to a Pk spike set on the centerline of the Possum Run Road (C.H. 320);

Thence, South 24 degrees 33 minutes 56 seconds West, passing an iron pin set for reference at 50.00 feet, a distance of 245.00 feet to the Place of Beginning, containing 0.232 acres according to survey by Warne R. Clancy, Professional Surveyor #7178, on July 21, 1998.


The grantees, his heirs and assigns do hereby covenant and agree that the parcel of land described in this instrument or any portion thereof does not constitute a principal building site under applicable zoning.

Iron pins set are #5 rebars with caps stamped "CLANCY 7178".

Bearings are based on Survey H-333.

K-9

NEW SPLIT
TAX MAP APPROVED
WARNE R. CLANCY
INITIAL DATE 8-24-98



Warne R. Clancy
Warne R. Clancy
Professional Surveyor #7178